# Boundaries of Bammert Farm


2004-2006

### Bammert Farm History

- Jonas Bammert original owner circa 1850 was logger and farmer.
- Known as the Best Farm in Keweenaw circa 1900 under Jonas and Joseph P. Bammert.
- Both died by 1912; Farm changed hands several times and ends up with Peterman Stores.
- 480 acres purchased by Joseph Lizzadro in 1934.
- 466 acres gifted by children of Joseph and Mary to Gratiot Lake Conservancy in 2004.

#### Bammert Farm

Old photograph of Bammert Farm courtesy of Frank Carlton



### Logging at Bammert Farm

Old photograph of Bammert Farm courtesy of Frank Carlton



# Jonas Bammert with Logs Eagle Harbor



#### Bammert Farm Preserve Goals

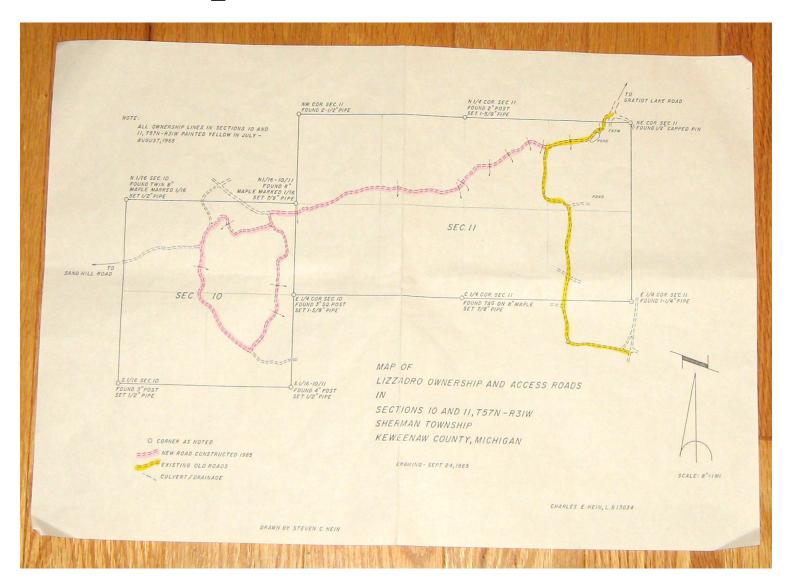
• History -- early mining, logging, farming

• Ecological Preservation


Working Forest

Education

### Map of Bammert Farm



# Gratiot Lake Conservancy Boundary Marker



#### Bammert Farm - JSL Boundary Old Phoenix Farm Road



### Old Farm Equipment Bammert Farm Section 11



#### Bammert Farm Old Log Culverts Section 11



# Twin Rock Piles Mark Old Road Section 11



### Old Rock Crossing Section 11

November 2005



### Virgin Pine Stump Section 11

November 2005



#### Old Road at South Boundary Section 11



### Evidence of Old Mining Activity Bammert Farm Section 11



# Quarter Corner Section 11 Middle of South Boundary Line



### Quarter Corner Section 11

November 2005



# Southeast Corner Bammert Farm Section 11



# Southeast Corner Bammert Farm Section 11



# West Quarter Corner Section 11



# West Quarter Corner Section 11



# East 1/16 Corner Section 10



#### South Line Section 10

November, 2006



#### South Line Section 10

Sandretto Brothers Hunting Knoll in Background




#### Sandretto Knoll

October 2005



#### Sandretto Knoll

October 2005



#### The Knoll - Section 10

November, 2006



Trees on the Knoll fell in the big rain of May, 2006



#### View of the Knoll from the West



#### View from the Southwest

November, 2006



#### Mike Sandretto Grandsons

John, Eric and Mike Olson dressing and hunting the Sandretto way in November, 2004!



# Southwest Corner Bammert Farm in Section 10



# Beaver Close-Up SW Corner of Bammert Farm in Section 10



#### Nick with Beaver SW Corner Bammert Farm Section 10

November, 2006



#### Middle of West Line Section 10 Bammert Farm



#### Beaver Dam Bammert Farm West Line



#### Beaver Dam

#### Bammert Farm West Line Section 10

November, 2006



# West Boundary Bammert Farm Section 10 from Middle of Beaver Dam

November, 2006



# Retreat to Wall of Beaver Dam Bammert Farm Section 10



### Beaver Dam - May 2006




# Northwest Corner Bammert Farm Section 10



#### Old School Foundation Section 10 Bammert Farm



# Discovery: Bear Latrine Bammert Farm Section 10



# Northeast 1/16 Corner Section 10 Bammert Farm Boundary on Section 11



### Nick on the North Line Bammert Farm Section 10



# The End